SDG indicator metadata

(Harmonized metadata template - format version 1.0)

0. Indicator information

0.a. Goal

Goal 5: Achieve gender equality and empower all women and girls

0.b. Target

Target 5.a: Undertake reforms to give women equal rights to economic resources, as well as access to ownership and control over land and other forms of property, financial services, inheritance and natural resources, in accordance with national laws

0.c. Indicator

Indicator 5.a.1: (a) Proportion of total agricultural population with ownership or secure rights over agricultural land, by sex; and (b) share of women among owners or rights-bearers of agricultural land, by type of tenure

0.d. Series

N/A

0.e. Metadata update

2021-09-15

0.f. Related indicators

SDG indicator 1.4.2.

0.g. International organisations(s) responsible for global monitoring

Food and Agriculture Organization of the United Nations (FAO)

1. Data reporter

1.a. Organisation

Food and Agriculture Organization of the United Nations (FAO)

2. Definition, concepts, and classifications

2.a. Definition and concepts

Definition:

The indicator consists of two sub-indicators.

Sub-indicator (a) is a prevalence measure. It measures the prevalence of people in the agricultural population with ownership or tenure rights over agricultural land, disaggregated by sex.

No. people in agricultural population with ownership or tenure rights over agricultural land $$\ast$$

* 100, by sex

Sub-indicator (b) focuses on gender parity, measuring the extent to which women are disadvantaged in ownership / tenure rights over agricultural land.

Number of women in the agricultural population with ownership or tenure
rights over agricultural land

Total in the agricultural population with ownership or tenure rights over
agricultural land

* 100, by
type of
tenure

Concepts and terms

The basic concepts and terms essential to collecting data needed to compute SDG indicator 5.a.1 are the following:

- Agricultural land
- Agricultural household
- Agricultural population
- Ownership and tenure rights over agricultural land

Agricultural land

Land is considered 'agricultural land' according to its use. The classes and definitions of land use are based on the classification of land use for the agricultural census recommended by the World Programme for the Census of Agriculture 2020. ¹

As shown in Figure 1 below, agricultural land is a subset of the total land of a country.

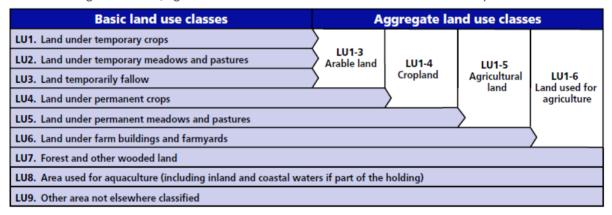


Figure 1. Classification of land use (WCA 2020)

In particular, agricultural land includes:

- LU1- land under temporary crops²
- LU2- land under temporary meadows and pastures³
- LU3- land temporarily fallow⁴

¹ FAO. 2015. World Programme for the Census of Agriculture 2020- Volume 1: Programme, concepts and definitions. FAO Statistical Development Series 15.

² Defined as: "all land used for crops with a less than one-year growing cycle" (WCA 2020). Temporary crops comprise all the crops that need to be sown or planted after each harvest for new production (e.g. cereals). The full list of crops classified as 'temporary' is provided in the WCA 2020, page 165 (http://www.fao.org/3/a-i4913e.pdf).

³ Defined as land that has been cultivated for less than five years with herbaceous or forage crops for mowing or pasture.

⁴ When arable land is kept at rest for at least one agricultural year because of crop rotation or other reasons, such as the impossibility to plant new crops, this is defined as temporarily fallow. This category does not include the land that it is not cultivated at the time of the survey but will be sowed and planted before the end of the agricultural year.

- LU4- land under permanent crops⁵
- LU5- land under permanent meadows and pastures⁶

Since indicator 5.a.1 focuses on agricultural land, it *excludes* all the forms of land that are not considered 'agricultural', namely:

- LU6- land under farm buildings and farmyards
- LU7- forest and other wooded land
- LU8- area used for aquaculture (including inland and coastal waters if part of the holding)
- LU9- other area not elsewhere classified

The land use class of agricultural land is with respect to a specific reference period; thus, the reference period should be specified when collecting data on land use.

Agricultural household

Ownership or tenure rights over agricultural land are specifically relevant to individuals whose livelihood relies on agriculture. These individuals are identified by way of whether or not their household can be classified as an *agricultural household* which for purposes of calculating indicator 5.a.1 is characterized by the following:

- A member or members of the household operated land for agricultural purposes *or* raised livestock over the past 12 months regardless of the final purpose of production and
- At least one member of the household operated land for agricultural purposes or raised livestock as an own-account worker

The definition considers that since agricultural land includes *both* crop land (LU1-LU4) and meadows and pastures (LU5), ownership or tenure rights over agricultural land are relevant for households operating land and / or raising or tending livestock. Engagement in forestry, logging, fishing and aquaculture activities is not included because the focus of the indicator is on agricultural land.

Households who have tenure rights over agricultural land but do not farm the land are excluded, because the indicator focuses on households whose livelihood is linked to practicing agriculture.

The long reference period (past 12 months) allows to capture agricultural households even if interviewed off-season. That is, since agricultural work is highly irregular and strongly affected by seasonality, if data collection adopts a short reference period, individuals engaged in agriculture because they did not practice agriculture at the time of the survey or because they were interviewed off-season may be excluded.

The specification "regardless of the final purpose of production" ensures the inclusion of households that produce only for own consumption. It addresses a common problem where agriculture practiced only or mainly for own consumption, without any market orientation (so, with no or little income) is not perceived as an economic activity.

⁵ Area that is cultivated with long term crops that do not need to be replanted every year, such as fruits and nuts, some types of stimulant crops, etc.

⁶ Land cultivated with herbaceous forage crops or is left as wild prairie or grazing land for more than five years.

Agricultural population

The reference population for indicator 5.a.1 is the population of *adult individuals living in agricultural households* (as *defined above*). The recommended definition of "adult" is one who is 18 years old or older, although countries may define this according to their context.

Once a household is classified as an 'agricultural household', all the adult household members are considered as part of the reference population (to be referred to simply as the "agricultural population" in this document).

The adoption of a household perspective is particularly important from the gender perspective, because in many agricultural households, women often consider themselves as not being involved in agriculture, whereas they provide substantive support to the household's agricultural activities. In addition, the individual's livelihood cannot be completely detached from the livelihood of the other household members; and in particular, for households operating land or raising livestock, land is an important asset for all the individuals and protects them in case the household dissolves.

Ownership and tenure rights over agricultural land:

It is challenging to define and to operationalize ownership and tenure rights in a way that provides reliable and comparable figures across countries.

Land ownership is a legally recognised right to acquire, to use and to transfer land. In private property systems, this is a right akin to a freehold tenure. However, in systems where land is owned by the State, the term 'land ownership' refers to possession of the rights most akin to ownership in a private property system. In this context, it is more appropriate to speak of **tenure rights**— for instance, long-term leases, occupancy, tenancy or use rights granted by the State, often for several decades, and that are transferrable.

Considering the above, as well as the need for comparability of estimates across countries, to determine whether an individual is said to have ownership or secure tenure rights to agricultural land three conditions (proxies) are considered:

Proxy 1- Presence of legally recognised documents in the name of the individual

Proxy 2- Right to sell

Proxy 3- Right to bequeath

Formal documentation

Proxy 1 refers to the existence of any document an individual can use to claim property rights before the law over an asset by virtue of the individual's name being listed as owner or holder on the document.

Given the differences between legal systems across countries it is not possible to provide an exhaustive list of documents that could be considered as formal proof of ownership or tenure security. However, depending on the national legal framework the following documents may be considered as formal written proof of ownership or secure tenure rights:

• **Title deed**: "a written or printed instrument that effects a legal disposition"⁷

-

⁷ Source: "Multilingual thesaurus on land tenure", FAO 2003

- **Certificate of occupancy or land certificate**: "A land certificate is a certified copy of an entry in a land title system and provides proof of the ownership and of encumbrances on the land at that time"⁸
- Purchase agreement: a contract between a seller and a buyer to dispose of land
- Registered certificate of hereditary acquisition
- Certificate of customary tenure: an official state document indicating the owner or holder of the land because customary law has recognized that particular person as the rightful owner. It can be used as proof of legal right over the land. These certificates include, among others, certificates of customary ownership and customary use.
- Registered certificate of perpetual / long term lease: "a contractual agreement between a landlord and a tenant for the tenancy of land. A lease or tenancy agreement is the contractual document used to create a leasehold interest or tenancy" 9
- Registered short term (less than 3 years) rental contract
- **Certificate issued for adverse possession or prescription**: *is a certificate indicating that the adverse possessor acquires the land after a prescribed statutory period.*

Findings from the EDGE (Evidence and Data for Gender Equality) project¹⁰ clearly show that focusing on legally recognized documents is not sufficient to analyse the complexity of rights related to land, especially in developing countries and from the gender perspective. The main factor limiting the universal applicability of legally recognized documents to define ownership is the diverse penetration of such legally binding documents.

Alienation rights

In lieu of formal written documentation, such as in countries where the state owns the land, it becomes crucial to take into account also the **alienation rights over land**, which can be present even in contexts where tenure rights are not formally documented. **Alienation** is defined as the ability to transfer a given asset during lifetime (Proxy 2- right to sell) or after death (Proxy 3- right to bequeath).

The "right to sell" refers to the ability of an individual to permanently transfer the asset in question in return for cash or in-kind benefits.

The "right to bequeath" refers to the ability of an individual to pass on the asset in question to other person(s) after their death, by written will, oral will (if recognized by the country) or when the deceased left no will, through intestate succession.

The right to sell and to bequeath are considered as objective facts that carry legal force as opposed to a simple self-reported declaration of tenure rights over land.

The decision to rely on the three proxies defined is based on the results of seven field tests conducted by the EDGE project. The tests demonstrated:

• The lack of reliability of reported ownership/possession. In fact, reported ownership/possession was often neither supported by any kind of documentation nor by the possession of any alienation right.

⁸ Source: "Multilingual thesaurus on land tenure", FAO 2003

⁹ Source: "Multilingual thesaurus on land tenure", FAO 2003

¹⁰ Source: "UN Methodological Guidelines on the Production of Statistics on Asset Ownership from a Gender Perspective" Draft Guidelines submitted at the UN Statistical Commission in March 2017

- The need to consider as 'owners' or 'holders of tenure rights' only the individuals who are linked to the agricultural land by an objective right over it, including both formal legal possession and alienation rights.
- The need to combine different proxies, as no single proxy is universally applicable in defining land ownership or secure tenure rights.

2.b. Unit of measure

(a) Proportion of total agricultural population with ownership or secure tenure rights over agricultural land, by sex; and (b) share of women among owners or rights-bearers of agricultural land, by type of tenure

2.c. Classifications

Classification of land use - World Census of Agriculture 2020 (WCA 2020).

3. Data source type and data collection method

3.a. Data sources

Recommended data sources

Indicator 5.a.1 focuses on adult individuals living in agricultural households, as defined above. Thus, the data required to estimate the indicator can be collected through agricultural surveys/ censuses or national household-based surveys having a suitable coverage of agricultural households.

Agricultural Survey: Agricultural surveys are a recommended data source for two main reasons:

- 1. The unit of analysis is the agricultural holding, and, in most countries, a one-to-one relationship exists between the household-sector agricultural holding and the agricultural household. Therefore, agricultural surveys capture well the reference population of indicator 5.a.1
- 2. Agricultural surveys can easily accommodate questions on agricultural land ownership and tenure rights since they frequently collect data regarding rights to agricultural land and data on agricultural production.

National household survey (NHS): ¹¹ National household surveys are a recommended data source for indicator 5.a.1 for several reasons:

- 1. National household surveys are the most common data source available in both developed and developing countries.
- 2. National household surveys tend to be very broad in scope and they are normally used to generate social, demographic and economic statistics. Therefore they: i) can accommodate questions needed for the computation of indicator 5a1; ii) allow exploring associations between the individual status on indicator 5a1 and other individual or household characteristics, such as education, health, income level, etc; iii) can include additional data for a more detailed analysis of the indicator (e.g., land size).

¹¹ Examples of NHS that could be used to generate the indicator 5.a.1 are: Household Budget Surveys (HBS), Living Standard Measurement Surveys (LSMS), Living Conditions Surveys, Labour Force Surveys (LFS) and Multipurpose Household Surveys. Demographic and Health Surveys (DHS) and Multiple Indicator Cluster Surveys (MICS) can be also used as data collection vehicle, provided that their individual questionnaires are administered to individuals beyond the age classes typically used in these surveys.

However, if an NHS is used to collect data to generate estimates for indicator 5.a.1, it is necessary to have a representative sample of agricultural households in the full sample. In addition, especially in countries where a low proportion of households is engaged in agricultural production, a pre-screening and oversampling may be needed, especially in urban and peri-urban areas.

Agricultural Census: In the absence of agricultural or household-based surveys, agricultural censuses can be used for collecting data on SDG 5.a.1. However, the Census presents some disadvantages:

- 1. The Census is usually conducted every 10 years; therefore, it cannot provide data to closely monitor the progress on indicator 5.a.1.
- 2. Data collection focuses on the structure of the population.
- 3. It heavily relies on proxy respondents, an approach which is less preferred option to self-responding recommended for indicator 5.a.1 (see below).

Data collection methods

In collecting data for indicator 5.a.1 through an agricultural survey, household survey or agriculture census, two decisions need to be made:

- i) Determine the number of adult members of an agricultural household (eligible respondents) on whom information is to be collected, and
- ii) Determine who should report this information

Possible options are shown in Table 1 below:

Table 1. Options for data collection

| Number of eligible respondents | Who should report | | | | |
|--------------------------------|-------------------|------------------|--|--|--|
| Number of engible respondents | Self-Respondent | Proxy-Respondent | | | |
| All | Option 1 | Option 3 | | | |
| Randomly selected number, n | Option 2 | Option 4 | | | |

When collecting data on asset ownership from a gender perspective, the self-respondent approach is recommended over the *proxy respondent approach*, where the most knowledgeable household member is usually interviewed to collect information on all the household members¹². Thus, among the possible options, Option 1 and Option 2 are recommended:

- **Option 1**: Self-respondent approach applied to all members. Each adult member of the household is interviewed on their ownership / tenure rights over agricultural land.
- Option 2: Self-respondent approach applied to a random sample of adult members of the household. Randomly selected adult household members are interviewed on their ownership / tenure rights over agricultural land.

In practice, due to budget constraints and interview time limitations, interviewing only n = 1 eligible respondent per household is the most viable option. However, if a country wants to study intra-household dynamics or to increase the precision of the 5a1 estimates, it may decide to collect information about two or more and even all adult household members.

¹² Findings from the pilot studies reveal that data from proxy respondents yield different estimates than self-reported data, with variations by asset, by type of ownership and by the sex of the owner. In particular, it was found that proxy-reported data decrease both women's and men's reported ownership of agricultural land. Such underestimation is greater for men (-15 percentage points) than for women (-10 percentage points), and is less pronounced when we consider documented ownership (-7 percentage points for men and -2 percentage points for women).

Minimum Set of Data

The minimum set of data needed to calculate the indicator is summarized in Table 2 below:

Table 2. Minimum set of data for indicator 5.a.1

| Data Item | Purpose |
|-------------------------------------------------------------------------------------------------------------------------------------------------------------------------------------------|----------------------------------------------|
| Whether or not the household has operated land for agricultural purposes and / or raised livestock over the past 12 months regardless of final purpose of production | To identify agricultural |
| Whether operating land or raising livestock was done only as wage labour | households |
| Sex of agricultural household member | To identify adult |
| Age of agricultural household member | agricultural population, by sex |
| For selected eligible respondent | |
| (Self-reported) Whether or not the individual owns or holds tenure rights to any agricultural land | |
| (Proxy 1a) Whether or not any of the land owned or held by the individual has a legally recognized document that allows protecting his/her ownership / tenure rights over the land | To identify land owners and/or tenure rights |
| (Proxy 1b) Whether or not the individual is listed as an owner or holder on any of the legally recognized documents, either alone or jointly with someone else | bearers over agricultural land |
| (Proxy 2) Whether or not the individual has the right to sell any of the agricultural land, either alone or jointly with someone else | based on the 3 proxies |
| (Proxy 3) Whether or not the individual has the right to bequeath any of the agricultural land, either alone or jointly with someone else | |

Questions to Identify agricultural households and adult Individuals in the agricultural population

As mentioned above, the reference population (denominator) for indicator 5.a.1 *are the adult individuals living in agricultural households*.

The module presented in Figure 2 suggests how to identify agricultural households when a household-based survey is used. Questions below should be asked to the most knowledgeable member of the household. They aim to capture household's involvement in agriculture over the past 12 months and screen out households where all members are involved in agricultural activity only as wage workers.

Figure 2. Module for identifying the agricultural households

| | Question | Function |
|----|-----------------------------------------------------------------------------------------------|---------------------------------|
| Q1 | Did this household operate any land ⁽¹⁾ for agricultural purposes in | Screening (farming) (Response = |
| | the last 12 months ⁽²⁾ ? | 1) |
| | 1. Yes | |
| | 2. No (go | |
| | to Q3) | |
| Q2 | Was farming performed | Filter out households where |
| | (tick all that apply) | farming was done only as wage |
| | For use / consumption of the household? | labor (Response= 3) |
| | 2. For profit / trade? | |
| | 3. As wage work for others? | |
| Q3 | Did this household raise or tend any livestock (e.g., cattle, goats, | Screening (livestock) (Response |
| | etc.) in the last 12 months? | = 1) |
| | 1. Yes | |
| | 2. No (question | 5 |
| | end) | |
| Q4 | Was raising/tending livestock performed | Filter out households where |
| | (tick all that apply) | raising/tending livestock was |
| | For use / consumption of the household? | |

| | Question | Function |
|----|--------------------------|-------------------------|
| 2. | For profit / trade? | done only as wage labor |
| 3. | As wage work for others? | (Response = 3) |

⁽¹⁾ Including orchards and kitchen gardens

- Did this household cultivate/use any land for agricultural purposes in the last 12 months?
- Did this household operate any land to produce crops in the last 12 months?
- Did this household cultivate/use any land to produce crops in the last 12 months?

Questions for collecting data on ownership or holder of tenure rights

The minimum set of data outlined in Table 2 can be collected at the *individual level* or at the *parcel level*. Two modules are presented below:

- 1. (Figure 3) A module that consists of minimum set of questions when collecting data at the individual level
- 2. (Figure 4) A module that can be appended to the survey when collecting the data at the parcel level

Module for collecting data at the individual level

Figure 3. Minimum set of questions collected at the individual-level

| rigure 5. Willimidin set of questions collected at the individual-level | | | | | |
|-------------------------------------------------------------------------|---------------------------------------------------|--|--|--|--|
| List of standard questions | Function | | | | |
| Q1. Do you hold (alternatively 'do you have, use or | Reported possession (i.e., self-perception of | | | | |
| occupy') any agricultural land, either alone or jointly with | respondent's possession status) | | | | |
| someone else? | This question refers to whether the | | | | |
| 1 - Yes | respondent, not the respondent's household, | | | | |
| 2 – No (end of the module) | holds any agricultural land. It measures | | | | |
| | reported possession, which captures the | | | | |
| | respondent's self-perception of his/her | | | | |
| | possession status, irrespective of whether the | | | | |
| | respondent has a formal documentation. | | | | |
| Q2. Is there a formal document for any of the agricultural | This question identifies whether there is a | | | | |
| land you use that is issued by or registered at the Land | legally recognized document for any of the | | | | |
| Registry/Cadastral Agency, such as a title deed, certificate | agricultural land the respondent reports | | | | |
| of ownership, certificate of hereditary acquisition, lease or | having. | | | | |
| rental contract? | Documented ownership / tenure rights refer to | | | | |
| 1 - Yes | the existence of any document an individual | | | | |
| 2 – No >> Q4 | can use to claim ownership or tenure rights in | | | | |
| | law over the land. | | | | |
| Q3a. What type of documents are there for the agricultural | The list of options presented here is indicative. | | | | |
| land you own, or hold use rights to? | It is of utmost importance that the list includes | | | | |
| | all the legal documents recognized/ | | | | |
| LIST UP TO 3. | enforceable by law according to the national | | | | |
| | land tenure system. | | | | |
| Codes for document type: | , | | | | |
| 1 - Title deed | | | | | |
| 2 - Certificate of customary ownership | | | | | |
| 3 - Certificate of occupancy | | | | | |
| 4 - Certificate of hereditary acquisition listed in | | | | | |
| registry | | | | | |
| 5 - Survey Plan | | | | | |
| 6 - Rental contract, registered | | | | | |
| 7 – Lease | | | | | |
| 8 – Other (specify:) | | | | | |
| o other (speedly) | | | | | |
| | | | | | |

⁽²⁾ Alternative phrasings:

| List of standard questions | Function |
|--------------------------------------------------------------|--------------------------------------------------|
| Q3b. Is your name listed on any of the documents as | Because individual names can be listed as |
| owner or rights use holder? | witnesses on a document, it is important to ask |
| 1 – Yes | if the respondent is listed "as an owner" or |
| 2 – No | "holder" on the document. The respondent |
| 98 - Don't know | does not need to show the document to the |
| 99 - Refusal | enumerator. |
| Q4. Do you have the right to sell any of the agricultural | Alienation rights- Proxy 2 |
| land you own, or hold use rights to, either alone or jointly | |
| with someone else? | This question obtains information on whether |
| 1 - Yes | the respondent believes that he/she has the |
| 2 – No | right to sell any of the agricultural land s/he |
| 98 - Don't know | reports possessing. When a respondent has |
| 99 - Refuses to respond | the right to sell the land, it means that he or |
| | she has the right to permanently transfer the |
| | land to another person or entity for cash or in- |
| | kind benefits. |
| Q5. Do you have the right to bequeath any of the land | Alienation rights- Proxy 3 |
| held (alternatively 'land possessed, used or occupied'), | |
| alone or jointly with someone else? | This question obtains information on whether |
| 1 - Yes | the respondent believes that he/she has the |
| 2 - No | right to bequeath any of the agricultural land |
| 98 - Don't know | he/she reports possessing. |
| 99 - Refuses to respond | When a respondent has the right to bequeath |
| | the land, it means that he/she has the right to |
| | give the land by oral or written will to another |
| | person(s) upon the death his/her death. |

Module where data are collected at the parcel level

Countries may opt to collect information at the parcel level for two reasons:

- 1. When the survey already includes a roster of agricultural parcels to which the questions on ownership or tenure rights can be integrated.
- 2. When they want to go beyond the minimum set of data for the computation of the indicator to collect a broader set of information to carry out a comprehensive analysis of women's and men's ownership, rights and control over the agricultural land¹³.

When a module on the ownership / tenure rights of agricultural land is appended to an existing survey, the total number and sequence of questions in the module will depend on the general objectives and structure of the survey. However, for calculation of SDG Indicator 5.a.1, the following rules should be followed:

i) If the main survey questionnaire already captures a roster of parcels belonging to the household, the respondent randomly selected to complete the module on agricultural land ownership / tenure rights should be asked if she/he held any agricultural land during the reference period. If yes, the respondent should report which parcels from this roster he/she possesses. In addition, the respondent should be given the opportunity to report any additional parcels not included in the household parcel roster. The questions in the module will only be asked for the agricultural parcels held by the respondent (see example in Figure 4 below).

¹³ A full list of data items, and their rationale can be found in UNSD (2019)

Figure 4. Parcel-level module on the ownership / tenure rights over agricultural land <u>based on household parcel roster</u>

Q0. Do you use, own, or hold any agricultural land, either alone or jointly with someone else, irrespective of whether the agricultural land is used by you or another household?

1 – Yes

2 – No (end of module)

| | Q1 | Q2 | Q3 | Q4 Q5 Q6 |
|--------------|----------------------------------------------------------------------------------------------------------------------------------------------------------------------------------------------------------|---------------------------------------------------------------------------------------------------------------------------------------------------------|--------------------------------------------------------------------------------------------------------------------------------------------------------------------------------------------------------------------------------|-----------------------------------------------------------------------------------------------------------------------------------------------------------------------------------------------------------------------------------------------------------------------------------------------------------------------------------------------------------------------------------------------------------------------------------------------------------------------------------------|
| Parcel ID | Parcel name ENUMERATOR: COPY HERE THE AGRICULTURAL PARCELS LISTED IN THE HOUSEHOLDS QUESTIONNAIRE THAT ARE HELD (SOLELY OR JOINTLY) BY THE RESPONDENT. THEN, ASK THE FOLLOWING QUESTIONS FOR EACH PARCEL | Under which tenure system is this [PARCEL]? 1- Customary 2- Freehold 3- Leasehold 4- State 5- Community/Group right 6- Cooperatives 7- Other (specify) | Q3 Is there a document or certificate for this agricultural [PARCEL] issued by the Land Registry/Cadastral Agency such as a title deed, certificate of hereditary acquisition, lease or rental contract? 1 - Yes 2 - No >> Q5 | What type of documents are there for this agricultural [PARCEL] and is your name listed on any of the documents as owner or right use holder? List up to 3 documents. 1 - Title deed 2 - Certificate of customary ownership 3 - Certificate of occupancy 4 - Certificate of hereditary acquisition listed in registry 5 - Survey Plan 6 - Rental contract, registered 7 - Lease 8 - Other (specify:) 1 - Yes 2 - No 98 - Don't 1 - Yes 2 - No 98 - Don't know 99 - Refuses to respond |
| 1 | | | 1_1 | DOCUMENT #1 DOCUMENT #2 DOCUMENT #3 DOC NAME DOC NAME DOC NAME TYPE LISTED TYPE LISTED TYPE LISTED |
| 2 | | | | |
| N | | | <u> </u> | |

Figure 5. Parcel-level module on the ownership / tenure rights of agricultural land based on respondent parcel roster.

Q0. Do you use, own, or hold rights for any agricultural land, either alone or jointly with someone else, irrespective of whether the agricultural land is used by you or another household?

1- Yes

2- No (end of module)

| 2- No (end | Z- No (end of module) | | | | | | | | | | | |
|-------------------|-----------------------|-----|------------------|-------------------|--------------------------------------------------------|---------------|-----------|------------------|--------------|--------|-----------------|--------------|
| | Q1 | | Q2 | Q3 | | | | Q4 | | | Q5 | Q6 |
| Parcel ID | Please tell | Und | der which tenure | Is there a | What type of documents are there for this agricultural | | | Do you have | Do you have | | | |
| | me about | sys | tem is this | document for | [PARCEL] | and is you | r name | listed on any | of the doc | uments | the right to | the right to |
| | each | [PA | RCEL]? | this agricultural | as owner | or right us | e holde | r? | | | sell this | bequeath |
| | agricultural | 1- | Customary | [PARCEL] | List up to | 3 docume | nts | | | | [PARCEL], | this |
| | parcel for | 2- | Freehold | issued by the | 1 - Title d | eed | | | | | either alone | [PARCEL], |
| | which you | 3- | Leasehold | Land | 2 - Certifi | cate of cus | tomary | ownership | | | or jointly with | either alone |
| | currently | 4- | State | Registry/Cadast | 3 - Certifi | cate of occ | upancy | | | | someone | or jointly |
| | use, own, or | 5- | Community/Gro | ral Agency, | 4 - Certifi | cate of her | editary a | acquisition list | ted in regis | stry | else? | with |
| | hold use | | up right | such as a title | 5 - Survey | / Plan | | | | | 1 - Yes | someone |
| | rights for, | 6- | Cooperatives | deed, | 6 - Rental | l contract, i | egistere | ed | | | 2 – No | else? |
| | either alone | 7- | Other (specify) | certificate of | 7 – Lease | | | | | | 98 - Don't | 1 - Yes |
| | or jointly | | | hereditary | 8 – Other | (specify: _ | |) | | | know | 2 – No |
| | with | | | acquisition, | | | | | | | 99 - Refuses | 98 - Don't |
| | someone | | | lease or rental | CODES FO | OR NAME L | ISTED? | | | | to respond | know |
| | else. Please | | | contract? | 1 - Yes | | | | | | | 99 - Refuses |
| | describe and | | | 1 – Yes | 2 – No | | | | | | | to respond |
| | give me the | | | 2 – No >> Q5 | 98 - Don' | | | | | | | |
| | name of each | | | | 99 - Refus | ses to resp | ond | | _ | | | |
| | parcel. | | | | DOCUMENT #1 DOCUMENT #2 DOCUMENT #3 | | | MENT #3 | | | | |
| | | | | | DOC | NAME | DOC | NAME | DOC | NAME | | |
| | | | | | TYPE | LISTED | TYPE | LISTED | TYPE | LISTED | | |
| 1 | _ | | . | | _ _ | _ _ | | | _ _ | _ _ | | |
| 2 | _ | | . | | _ _ | _ _ | | | _ _ | _ _ | | |
| | _ | | . | | _ | _ | | 1_1 | _ | | | |
| N | | | | | _ _ | _ _ | | | _ _ | | | |

ii) If all household members are interviewed, a roster of parcels should be created at the household level and the same procedure described in rule (i) should be followed for each household member.

iii) If the main survey questionnaire does not include a roster of parcels at the household level and one randomly-selected adult household member will be administered the module on agricultural land ownership /tenure rights, a roster of parcels can be created in the individual questionnaire by asking the respondent to list all of the parcels that s/he holds (see example in Figure 5).

3.b. Data collection method

The data should be collected through surveys that collect information on individual's land ownership and tenure rights. The recommended data sources and the questions that should be used to collect the minimum set of data are described in section 3.a.

3.c. Data collection calendar

The data collection calendar depends on the frequency of surveys required to compute the indicators. FAO is engaging with countries to include the questions needed to measure the indicator into their existing national surveys, i.e. household-based surveys, agricultural surveys and censuses through capacity development activities at national/regional levels and provision of technical assistance needed to compute the indicator.

3.d. Data release calendar

The data release depends highly on the frequency of surveys required to compute the indicators.

3.e. Data providers

National Statistical Offices. If agricultural surveys or censuses are used, the responsible organization may be the Ministry of Agriculture or, more generally, the organization responsible for agricultural surveys or censuses in the country.

3.f. Data compilers

FAO

3.g. Institutional mandate

Article I of the FAO constitution requires that the Organization collect, analyses, interpret and disseminate information relating to nutrition, food and agriculture http://www.fao.org/3/K8024E/K8024E.pdf..

4. Other methodological considerations

4.a. Rationale

Indicator 5.a.1 aims to monitor the gender balance on ownership / tenure rights over agricultural land. Sub-indicator (a) and sub-indicator (b) are based on the same data and they monitor ownership / tenure rights from two different angles. While sub-indicator (a) uses the total male/female agricultural population

as reference population, and it tells us how many male/female own land, sub-indicator (b) focuses on the agricultural population with land ownership/tenure rights, and it tells us how many of them are women.

Therefore, it is sufficient to have:

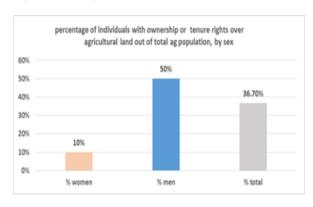
- A. The number of adult individuals in agriculture with ownership or tenure rights over agricultural land (by sex), and
- B. The total adult agricultural population

An illustration of how to compute the sub-indicators is presented here, using the data in Table 3.

Table 3. Data for Illustrative example

| | Male | Female | Total |
|----------------------------------------------------------------------------------------------------|------|--------|-------|
| Adult individuals in agricultural population with ownership / tenure rights over agricultural land | 100 | 10 | 110 |
| Agricultural population | 200 | 100 | 300 |

Sub-indicator (a): prevalence of people in the agricultural population with ownership or tenure rights over agricultural land.

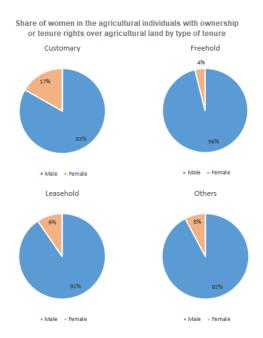


The sub-indicator (a) measures the percentage of individuals with ownership or secure tenure rights over agricultural land among the total agricultural population, by sex In this example, overall, 37 percent (110/300*100) of the agricultural population has ownership or tenure rights over agricultural land. When the indicator is disaggregated by sex, gender disparities become visible: 50 per cent of the adult men living in agricultural households (100/200*100) own or hold secure tenure rights over agricultural land compared to 10 per cent of adult women (10/100*100).

To construct part (b) we will need to include the type of tenure variable for each parcel that the individuals hold. Therefore, the data needs to be collected at the parcel level. The table below presents an extension of the previous example.

| | Type of tenure | Male | Female | Total |
|----------------------------------------------------------------------------------------------------------|----------------|------|--------|-------|
| Adult individuals in agricultural households with ownership / tenure rights over agricultural land | Customary | 15 | 3 | 18 |
| | Freehold | 25 | 1 | 26 |
| | Leasehold | 48 | 5 | 53 |
| | Others | 12 | 1 | 13 |
| | TOTAL | 100 | 10 | 110 |

Sub-indicator (b): share of women



This sub-indicator (b) focuses on the total number of people (living in agricultural households) with ownership or secure tenure rights over agricultural land. The purpose of this sub-indicator is to show how many of these individuals are women by type of tenure. In this example, we can see that independently of the type of tenure, women have less probability of owning or having secure tenure rights over agricultural land. The gap is significantly higher when we consider freehold tenure: only 4 per cent are women (1/26*100) as compared to 17 per cent among the customary tenure system (3/18*100).

4.b. Comment and limitations

If a country adopts the strategy of interviewing one randomly selected eligible respondent per agricultural household, this may result in a small sample size. Countries are recommended to take into consideration the impact on the expected sample size on the precision of the estimates. If necessary, countries may consider interviewing more than one eligible respondent per agricultural household, or all eligible respondents. Alternatively, countries may consider collecting information on all eligible respondents through a proxy respondent.

It is critical that the list of legally binding documents proposed above is customized in order to consider only documents that are enforceable before the law and that guarantee individual's tenure rights in the national context.

4.c. Method of computation

How the indicator is calculated:

The indicator 5.a.1 considers as owners or holders of secure tenure rights to agricultural land all the individuals in the reference population who:

- Are listed as 'owners' or 'holders' on a written legal document that testifies security of tenure over agricultural land

OR

- Have the right to sell agricultural land

OR

Have the right to bequeath agricultural land

The presence of one of the three proxies is sufficient to define a person as 'owner' or 'holder' of secure tenure rights over agricultural land. The advantage of this approach is its applicability to different countries. Indeed, based on the analysis of the seven EDGE pilot countries, these proxies provide the most robust

measure of ownership/tenure rights that is comparable across countries. In fact, individuals may still have the right to sell or bequeath an asset in the absence of legally recognized document, therefore the indicator combines documented ownership / tenure rights with the right to sell or bequeath to render it comparable across countries.

Operationalization of indicator 5.a.1 expressed through mathematical formulas are the following: Sub-indicator (a)

Total agricultural population with:

Legally recognized document on agricultural land OR the right to sell it OR the right * 100, by

sex

to bequeath it

Total agricultural population

Sub-indicator (b)

Number of women in agriculture with:

Legally recognized document on agricultural land OR the right to sell it OR the right

to bequeath it

* 100, by type

Number of people in agriculture with:

of tenure

Legally recognized document on agricultural land OR the right to sell it OR the right to bequeath it

4.d. Validation

FAO is responsible to check the syntaxes used in the computation of the indicator as well as the questions.

4.e. Adjustments

No adjustment with respect to use of standard classification and harmonization of breakdown for age groups and other dimension is performed.

4.f. Treatment of missing values (i) at country level and (ii) at regional level

At country level

No imputation of data is made at country level.

• At regional and global levels

No imputation of data is made at the regional and global level.

4.g. Regional aggregations

Weighted regional aggregates will be generated only if a sufficient number of countries in the region report on the indicator.

4.h. Methods and guidance available to countries for the compilation of the data at the national level

Countries can rely on the background paper describing the methodology and other relevant documents available at http://www.fao.org/sustainable-development-goals/indicators/5a1/en/?ADMCMD_view=1as well as the e-learning available at https://elearning.fao.org/course/view.php?id=363

4.i. Quality management

Logical and arithmetic control of reporting data is carried out.

4.j Quality assurance

FAO is collaborating with the countries to design/ complete/ improve the survey questionnaires and contributing to develop and check the syntaxes used to compute the indicator. The microdata of surveys utilized in the computation of indicators are collected by the national institutions, hence their quality rests with the data producers.

4.k Quality assessment

Quality assessments are performed on the final estimation of the indicator when it is updated and compared with previous results. Some countries have data that needs to be assessed further, either check on the raw data and/or the processing of data.

5. Data availability and disaggregation

Data availability:

As a new indicator, 5.a.1 is not yet produced by any country as of 2017.

Breakdown of the number of countries covered by region is as follows:

| World | | |
|---------------------------------|---|--|
| Africa | | |
| Northern Africa | | |
| Sub-Saharan Africa | | |
| Eastern Africa | 4 | |
| Middle Africa | | |
| Southern Africa | | |
| Western Africa | 3 | |
| Americas | | |
| Latin America and the Caribbean | 1 | |
| Caribbean | | |
| Latin America | | |
| Northern America | | |
| Asia | | |
| Central Asia | | |
| Eastern Asia | | |
| Southern Asia | 1 | |
| South-Eastern Asia | 1 | |
| Western Asia | | |

| Europe | |
|---------------------------|--|
| Eastern Europe | |
| Northern Europe | |
| Southern Europe | |
| Western Europe | |
| Oceania | |
| Australia and New Zealand | |
| Melanesia | |
| Micronesia | |
| Polynesia | |

Disaggregation*:

We can distinguish between levels of disaggregation which are 'mandatory' for the global monitoring and levels of disaggregation which are recommended especially for the country level analysis, as they provide insights for policy making.

'Mandatory' levels of disaggregation

• [for sub-indicator (a)] sex of the individuals

'Recommended' levels of disaggregation

(not exhaustive list)
[for both sub-indicators]

- Income level
- age group
- ethnic group
- geographic location (urban/rural)
- tenure type
- type of legally recognized document

6. Comparability / deviation from international standards

Sources of discrepancies:

There is currently no known source of difference.

7. References and Documentation

URL: http://www.fao.org/sustainable-development-goals/indicators/5.a.1/en/